

780-796 Northwoods Boulevard, Vandalia, OH 45377

1,600 SF FOR LEASE



Property Details:

- · Kroger-anchored center located in the northern suburbs of Dayton, OH metro
- · Directly off Interstate 75 / Northwoods Blvd. exit.
- · Large pylon signage available on Interstate 75
- · Approximately 1.4 million customers visit the center every year, per Placer.ai

Demographics:			
2023 Estimates	1 Mile	3 Mile	5 Mile
Population	4,591	21,199	69,835
Households	2,011	9,172	28,789
Average Household Income	\$91,622	\$109,322	\$108,691
Total Number of Employees	2,567	10,645	26,746

Traffic Counts:

Inrix 2022	ADT
I-75	84,212

Contact: **Zachary Schunn**

513.489.3343 x5 zschunn@edgegp.com

Mike Halonen

513.489.3343 x1 mhalonen@edgegp.com

Surrounding retailers include:



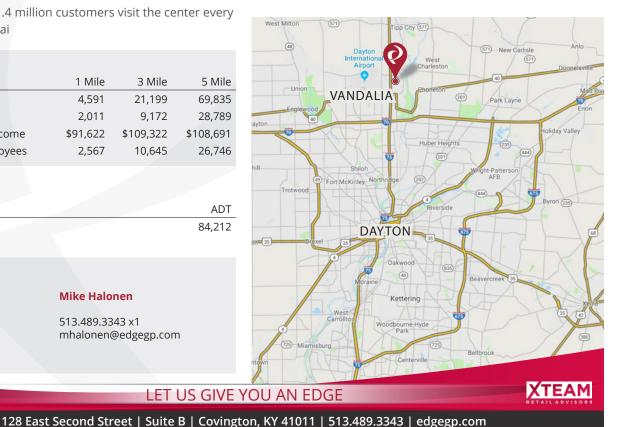


R DOLLAR TREE





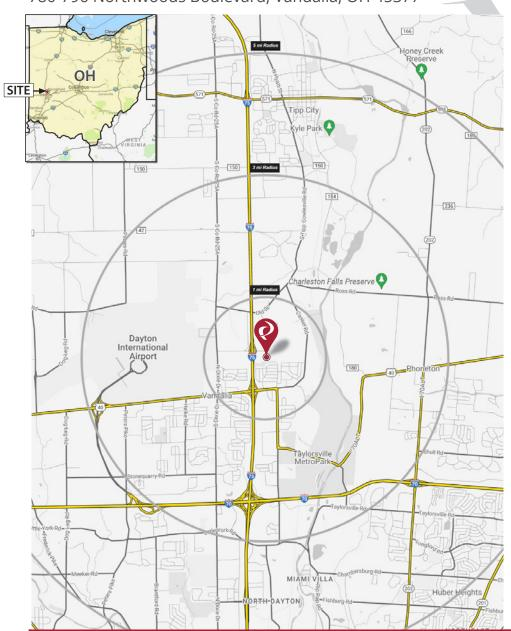






780-796 Northwoods Boulevard, Vandalia, OH 45377

Map and Demographics



Summary Profile

2010-2020 Census, 2023 Estimates with 2028 Projections Calculated using Weighted Block Centroid from Block Groups



Lat/Lon: 39.8994/-84.1841

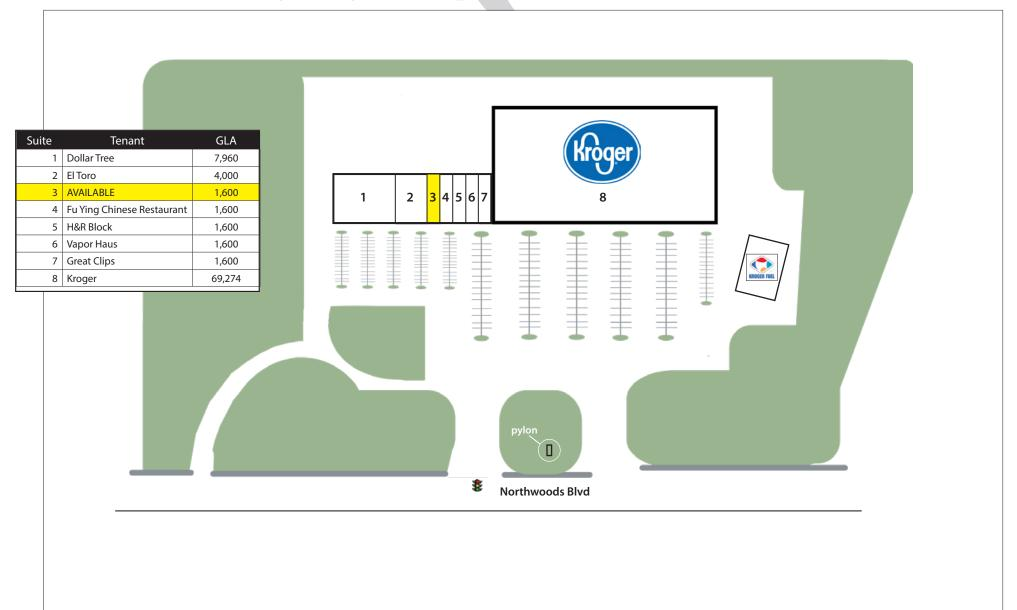
780 Northwoods Blvd	1 mi radius	3 mi radius	5 mi radius
Vandalia, OH 45377	Taulus	radius	radius
Population			
2023 Estimated Population	4,591	21,199	69,83
2028 Projected Population	4,397	21,192	70,58
2020 Census Population	4,768	21,277	70,54
2010 Census Population	4,773	20,040	65,42
Projected Annual Growth 2023 to 2028	-0.8%	-	0.29
Historical Annual Growth 2010 to 2023	-0.3%	0.4%	0.59
2023 Median Age	41.0	41.5	40.
Households			
2023 Estimated Households	2,011	9,172	28,78
2028 Projected Households	1,887	8,965	28,54
2020 Census Households	2,103	9,209	29,03
2010 Census Households	2,025	8,512	26,53
Projected Annual Growth 2023 to 2028	-1.2%	-0.5%	-0.29
Historical Annual Growth 2010 to 2023	-	0.6%	0.79
Race and Ethnicity			
2023 Estimated White	87.2%	85.2%	80.99
2023 Estimated Black or African American	7.1%	8.1%	11.09
2023 Estimated Asian or Pacific Islander	1.6%	2.1%	2.69
2023 Estimated American Indian or Native Alaskan	0.1%	0.1%	0.29
2023 Estimated Other Races	4.0%	4.5%	5.39
2023 Estimated Hispanic	2.6%	2.8%	3.39
Income			
2023 Estimated Average Household Income	\$91,622	\$109,322	\$108,69
2023 Estimated Median Household Income	\$68,487	\$83,986	\$80,01
2023 Estimated Per Capita Income	\$40,295	\$47,419	\$44,88
Education (Age 25+)			
2023 Estimated Elementary (Grade Level 0 to 8)	1.3%	1.3%	1.59
2023 Estimated Some High School (Grade Level 9 to 11)	4.4%	4.7%	4.09
2023 Estimated High School Graduate	35.4%	29.6%	29.29
2023 Estimated Some College	24.8%	23.7%	24.69
2023 Estimated Associates Degree Only	12.1%	10.7%	11.49
2023 Estimated Bachelors Degree Only	13.1%	18.8%	17.99
2023 Estimated Graduate Degree	8.9%	11.2%	11.49
Business			
2023 Estimated Total Businesses	190	865	2,33
2023 Estimated Total Employees	2.567	10,645	26.74
2023 Estimated Employee Population per Business	13.5	12.3	11.
2023 Estimated Residential Population per Business	24.1	24.5	29.
©2024, Sites USA, Chandler, Arizona, 480-491-1112 Demographic Source: Applied Geographic Solutions 11/2023, TIGER Geography - R			20.

128 East Second Street | Suite B | Covington, KY 41011 | 513.489.3343 | edgegp.com



780-796 Northwoods Boulevard, Vandalia, OH 45377

Site Plan





780-796 Northwoods Boulevard, Vandalia, OH 45377

Market Aerial



780-796 Northwoods Boulevard, Vandalia, OH 45377







Contact:

Zachary Schunn 513.489.3343 x5 zschunn@edgegp.com

Mike Halonen

513.489.3343 x1 mhalonen@edgegp.com

128 East Second Street Suite B Covington, KY 41011 513.489.3343 edgegp.com



